



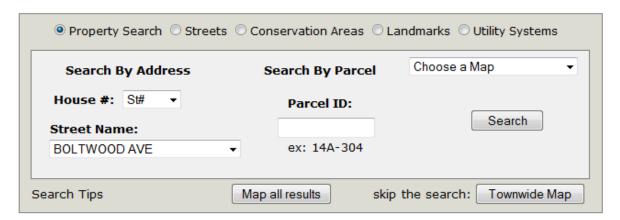
Amherst Maps uses a flexible search interface to get you to the property of your choice. This system supports a Search by Address, Search by Parcel, or any combination of the two. The following are a few search examples.

#### Street Search

• Choose a Street Name to see a grid listing all properties on the street.

Click the "Map It" link to get a map of that property or click the "Download PDF" link for a property card of that property.

The following is an example search of Boltwood Avenue properties:



Мар	Parcel ID	Site Address	<b>Property Card</b>	Description	FY 2012 Assessment	FY 2011 Assessment
Map It!	14A-304	4 BOLTWOOD AVE	Download PDF	TOWN HALL	\$2,651,500	\$2,547,400
Map It!	14A-264	14 BOLTWOOD AVE	Download PDF	GRACE CHURCH	\$1,226,100	\$1,325,700
Map It!	14A-264	18 BOLTWOOD AVE	Download PDF	GRACE CHURCH	\$1,226,100	\$1,325,700
Map It!	14A-267	30 BOLTWOOD AVE	Download PDF	LORD JEFF INN	\$4,650,400	\$832,600
Map It!	14A-272	46 BOLTWOOD AVE	Download PDF	PORTER HOUSE	\$682,600	\$780,500
Map It!	14A-273	62 BOLTWOOD AVE	Download PDF	GARMAN HOUSE	\$567,900	\$607,400



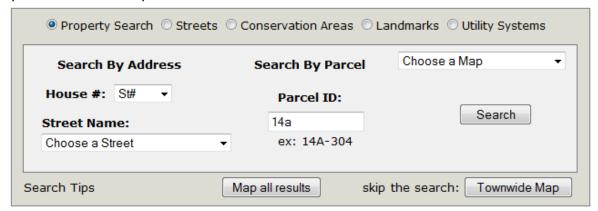
## Search by Parcel ID

• Type in a Parcel Map & Lot number and hit enter or click the Search Button to see the result(s). In this case, there is one result:

Search By Address	Search By Parcel	Choose a Map
<b>House #:</b> S# ▼	Parcel ID:	
Street Name:	14a-304	Search
Choose a Street	▼ ex: 14A-304	

Мар	Parcel ID	Site Address	Property Card	Description	FY 2012 Assessment	FY 2011 Assessment
Map It!	14A-304	4 BOLTWOOD AVE	Download PDF	TOWN HALL	\$2,651,500	\$2,547,400

 The following is a search that includes just the map number, which results in a list of properties on tax map 14A:



Мар	Parcel ID	Site Address	Property Card	Description	FY 2012 Assessment	FY 2011 Assessment
Map It!	14A-216	SOUTH PROSPECT ST	Download PDF	Park Lot	\$188,000	\$211,700
Map It!	14A-330	AMITY ST	Download PDF	AMITY PARKING LOT	\$336,800	\$211,500
Map It!	14A-331	AMITY ST	Download PDF	Vacant Undev.	\$100	\$100
Map It!	14A-91	BLUE HILLS RD	Download PDF	Vacant Undev.	\$1,300	\$5,400
Map It!	14A-154	DANA PL	Download PDF	Vacant Res.	\$144,600	\$158,800
Map It!	14A-132	DANA ST	Download PDF	Vacant Undev.	\$100	\$100
Map It!	14A-1-302	KELLOGG AVE	Download PDF	BY CLARK HOUSE	\$132,700	\$164,600
Map It!	14A-1-303	LESSEY ST	Download PDF	SWEETSER PARK	\$4,700	\$4,700
Map It!	14A-94	NORTH PLEASANT ST	Download PDF	CENTRAL FIRE STATION- PARKING AREA	\$167,900	\$175,000
Map It!	14A-327	NORTH PROSPECT ST	Download PDF	Undev Land	\$900	\$1,000

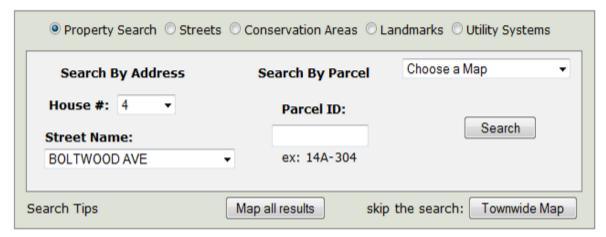
 $1\; 2\; 3\; 4\; 5\; 6\; 7\; 8\; 9\; 10\; ...$ 

In cases like this one, where there are many results, the list is divided up into pages of 10 search results; clicking a page number will bring you to the associated page.



#### Multi-Field Search: Address Number & Street

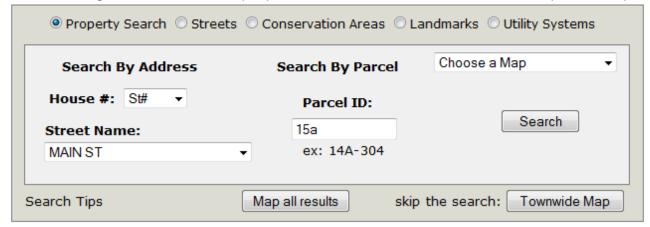
• The following is a search for properties on Boltwood Avenue with an address number that starts with "4." The result includes 4 & 46 Boltwood Avenue:



Мар	Parcel ID	Site Address	<b>Property Card</b>	Description	FY 2012 Assessment	FY 2011 Assessment
Map It!	14A-304	4 BOLTWOOD AVE	Download PDF	TOWN HALL	\$2,651,500	\$2,547,400
Map It!	14A-272	46 BOLTWOOD AVE	Download PDF	PORTER HOUSE	\$682,600	\$780,500

#### Multi-Field Search: Street & Parcel ID

The following is a search for all properties on Main Street that are on tax parcel map 15A



Мар	Parcel ID	Site Address	<b>Property Card</b>	Description	FY 2012 Assessment	FY 2011 Assessment
Map It!	15A-105	MAIN ST	Download PDF	Church V	\$140,000	\$151,000
Map It!	15A-26	693 MAIN ST	Download PDF	WATSON FARM	\$1,374,600	\$1,482,400
Map It!	15A-15	699 MAIN ST	Download PDF	Single Fam	\$337,100	\$333,400
Map It!	15A-10	702 MAIN ST	Download PDF	Apt 4 - 8 Com	\$445,500	\$490,500
Map It!	15A-87	710 MAIN ST	Download PDF	Single Family	\$206,500	\$207,700